# Downtown Atascadero Enhancement


A vision for the future



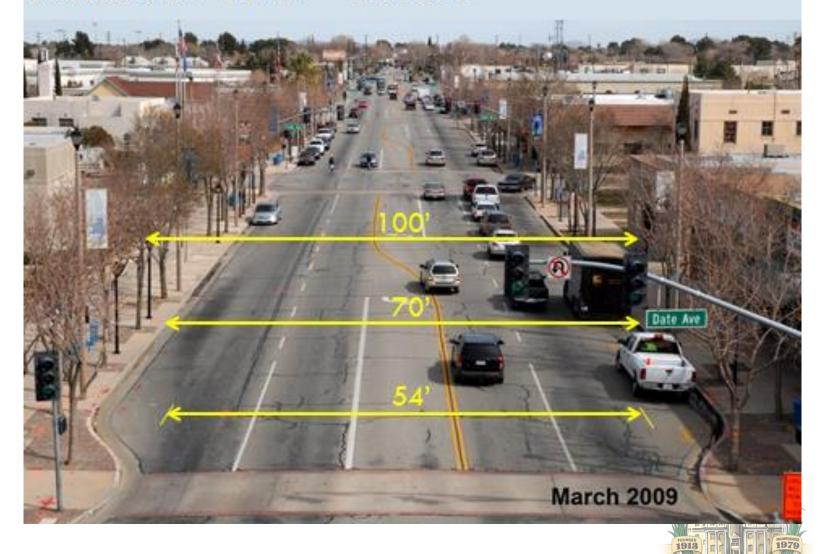
# The 1950's

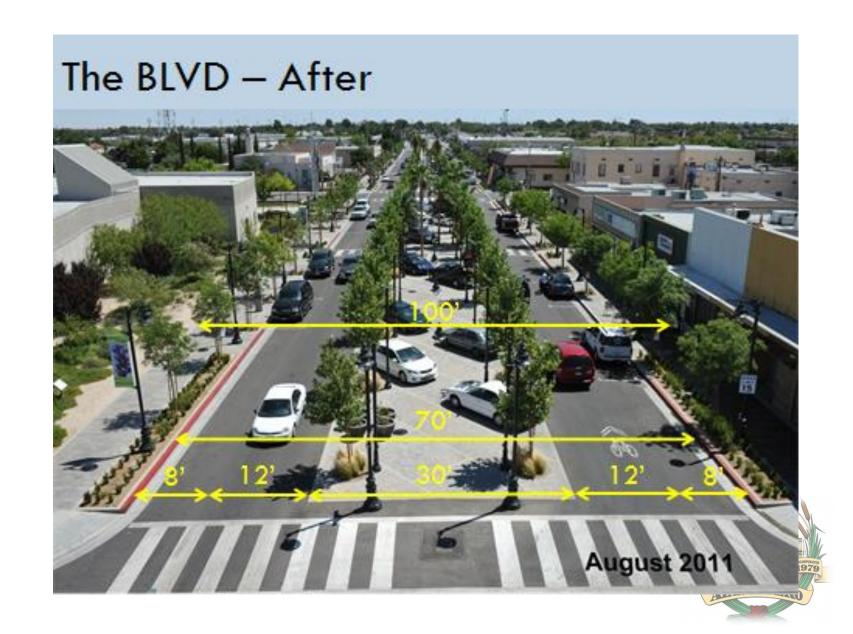


### 



## Lancaster Blvd - Before





# Why?

- Increase pedestrian, bicycle and vehicle safety
- Enhance appearance
- Increase commerce
- Increase parking opportunities (more than 120 spaces!)
- Connect downtown businesses on both sides of El Camino
- Design road to encourage vehicles to obey traffic speeds
- Placemaking...



## What concerns have we heard?

Emergency vehicle access

Public Safety/Crosswalk control

Congestion/School traffic



#### How have we addressed concerns?

Emergency Vehicle Access



### How have we addressed concerns?

Public Safety



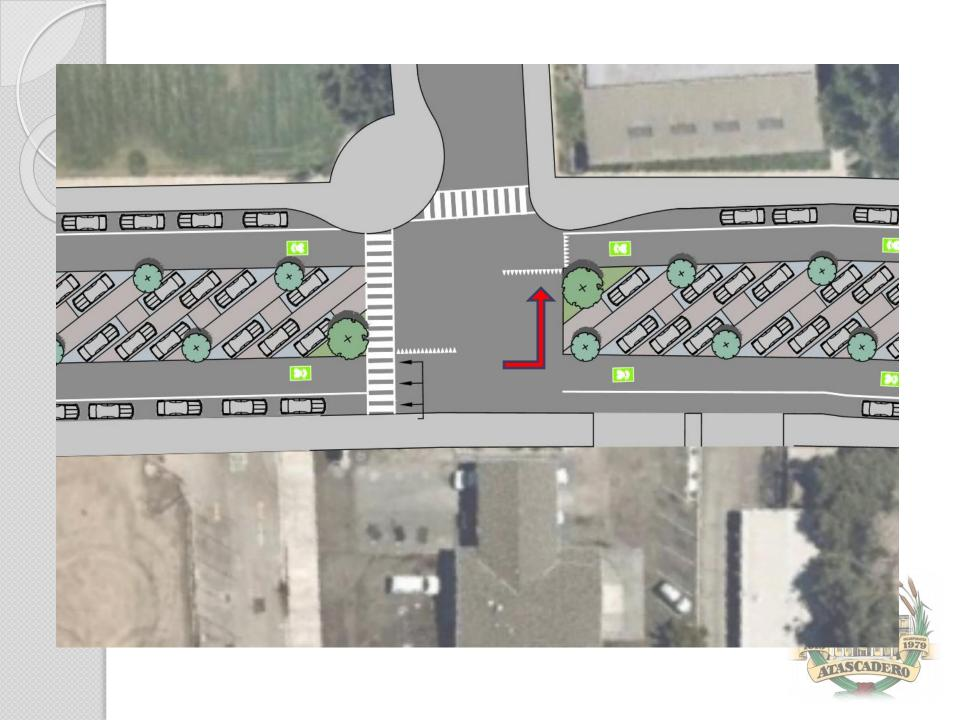
## Congestion

Dedicated turn lanes on Traffic Way

 Delay is only on school days during short time period of pickup/drop off

 Delay reduced by Pedestrian Beacon Hawk and new turn lanes







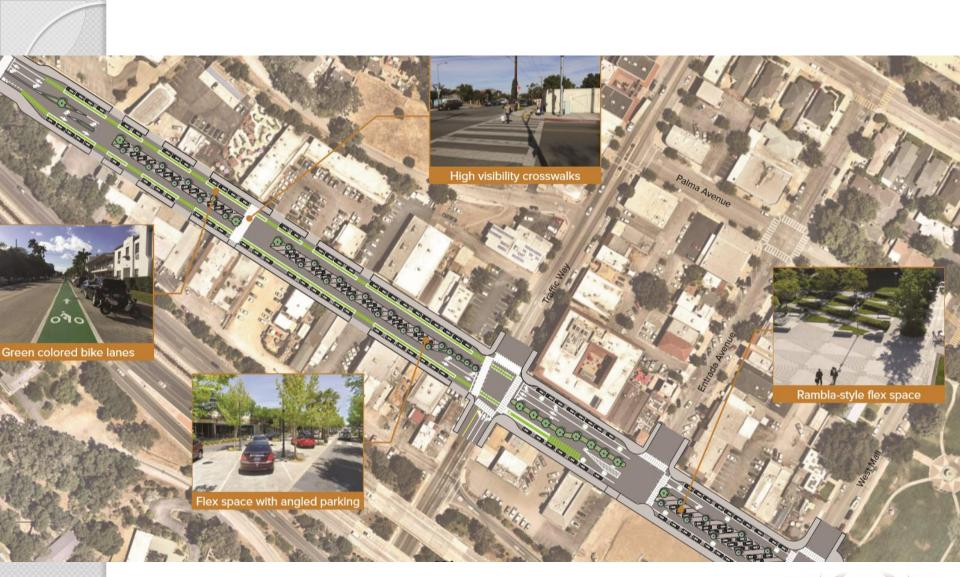














## **Placemaking**

- Human scale designed for people
- Walkable pedestrian and bikable
- Quality
- Safe
- Connected
- Welcoming
- Authentic experiences
- Accessible
- Comfortable
- Sociable –a physical fabric where people can connect
- Promote and facilitate civic engagement.

